### **National Report from Iceland**

The General Assembly of NKG - Planet Ocean and Geodesy

5. – 8. September 2022 Copenhagen, Denmark

Þórarinn Sigurðsson Guðmundur Valsson National Land Survey of Iceland



### The National Land Survey of Iceland

- Main activities are within Geodesy, GIS and Remote Sensing
- Responsible for mapping and monitoring of 103.000 km<sup>2</sup>
- 23 employees
- 3 employees at Geodesy





### **Administration**

- New Director General for at least for one year
  - Gunnar H. Kristinsson
- A new office in Akranes
  - Due to mold and mildew in our current location
  - Hopefully, this year
- Possibility of a merge with some other institution in near future
- We will still be under the Ministry of the Environment, Energy and Climate



### Geodetic activities 2019-2022

- Work on the CORS network for Iceland
- Reprocessing data from all CORS in Iceland
- Maintenance/monitoring of the geodetic networks due to crustal deformation
- Accurate 0 contour line in ISH2004
- Database for geodetic benchmarks
  - New Geodetic Map Viewer
- Unrest in Reykjanes peninsula
- GNSS campaign for the National Power Company
- New INSAR map of Iceland 2015-2020

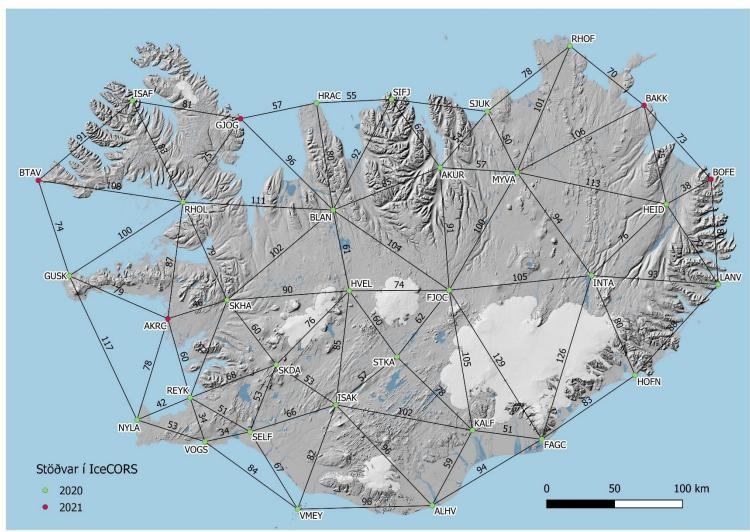


#### **IceCORS** - The Icelandic CORS network

- The first stage of building up a CORS network for Iceland is completed
  - Today we are operating 32 stations
  - We use GNSMART from Geo++
  - Use of older GPS receivers like Trimble NetR5
- The stations are also a part of the NKG AC center project
- Cooperation with the geophysical community and foreign institutions like BKG and BAdW
- Successful testing of sending out streams both in ISN2016 and ISN\_DRF
- All data are available free of charge



### **IceCORS**

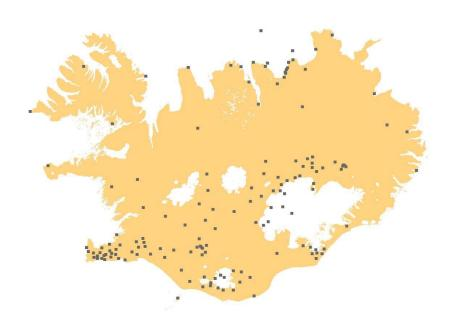






### Processing of all CORS data in Iceland

- Processing GPS only with Bernese NKG AC style
- Reprocessing period 1999-2021
- Around 80 118 stations
- Fixed stations: HOFN, HERS, NYA1, ONSA, QAQ1, SCOR, TRO1, WSRT, PDEL,STJO,CHUR,TIXI,BRMU,N RIL
- IGb14 Geodetic Datum





### The Height Reference System, ISH2004

- Continue with establishment of the ISH2004
  - Densifying the network
    - Kjölur, new levelline
- Re-computation of ISH2004
  - Finished computation of the Kjölur levelling line
  - Re-computation of ISH2004 in southwest Iceland with updated land uplift model
- Control surveying on old levelling line
  - GNSS surveying, 40-45 hours on each benchmark
  - Vestfirðir 2019
  - Dalir og Barðaströnd 2019
  - Vestfirðir og Húnavatnssýslurnar 2020

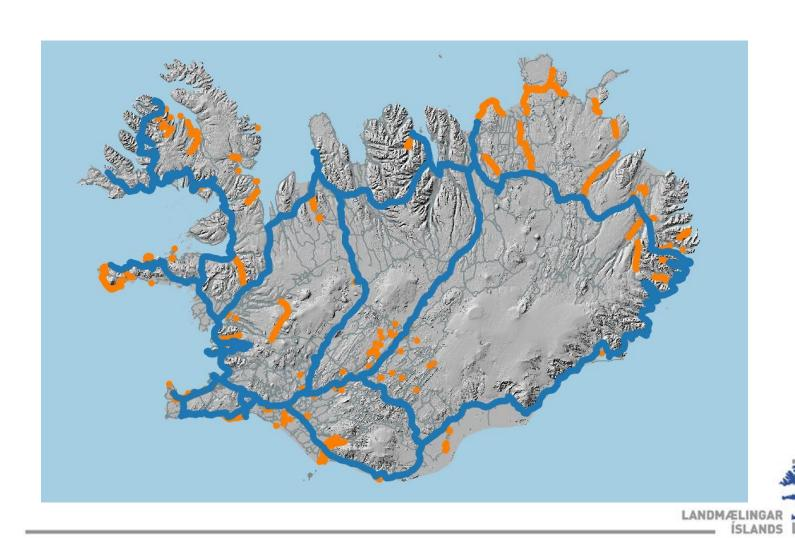


### The Kjölur levelling line

- 220 km over Kjölur highland route
- Geometric and trigonometric levelling
- 32mm fit between ISH2004 benchmarks in north and south
- Data from 2010-2019



## Possible use of old levelling data from the road administration



### Surveying and mapping in municipalities

- Local benchmarks to ISN2016
- Local height and harbor systems to ISH2004
- Very accurate 0 contour line in ISH2004 with drone
- Drone maps of small towns



# Database for geodetic benchmarks + Map Viewer



### Other Tasks (1)

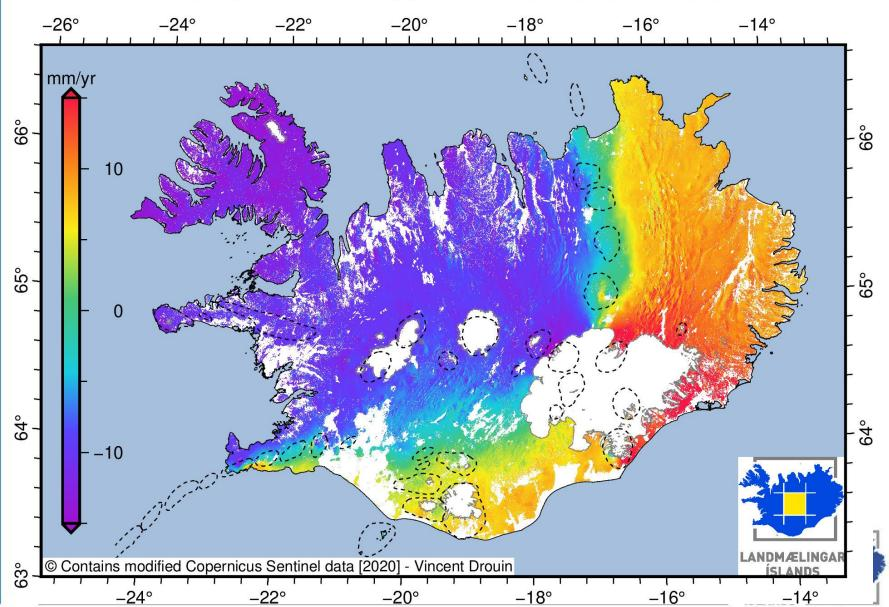
- Investigate and determine landuplift
  - Landsvirkjun National Power Company of Iceland
    - Hydro stations on Þjórsársvæði
      - The water surface on the lake Pórisvatn "leaned / tilted"
    - Hydro station on Blöndulón
    - Hydro station on Kárahnjúkar
- IceCORS and farming
  - Cooperation with the Agricultural University in Hvanneyri
  - Focus on very affordable GNSS solutions
- We've published a new coordinate transformation tool COCODATI
- NKG Science week 2020



### Other Tasks (2)

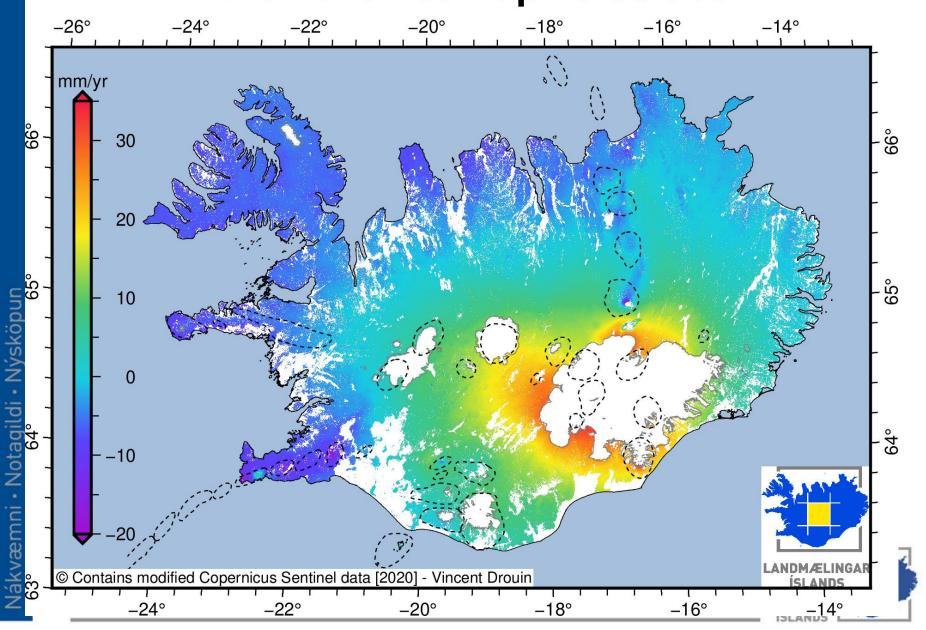
- DORIS was moved from Reykjavík to Höfn
- Patch for Reykjanes
  - INSAR
  - GNSS
- New INSAR map of Iceland 2015-2020
  - Based on Sentinel 1 data from 2015 to 2020
  - Work done by Vincet Drouin
- More details
  - Geophysical Research Letter: Countrywide Observation of Plate Spreading and Glacial Isostatic Adjustment in Iceland Infered by Sentinel-1 Radar Interferometry, 2015-2018





Nákvæmni • Notagildi • Nýsköpun

#### 2015-2020 near-Up velocities



# Long-term goals and measures for the next years

- Continue with establishment of the IceCOR network
  - Renew the equipment
  - Testing and evaluate the accuracy, reliability and the performance
  - Build up higher densities in some part of Iceland
  - IceCORS and farming
- Maintenance/monitoring of the geodetic networks due to crustal deformation
  - ISN2016
  - ISH2004
  - IceCORS
- Create a database for "all" Icelandic geodetic benchmark
- New 1<sup>st</sup> order gravity network 2022-2026
- Study the use of InSAR data in deformation models
- InSAR database of major events in Iceland
- Unrest and eruption in Iceland



### Thank you

thorarinn.sigurdsson@lmi.is

