

# **NKG General Assembly 2014** LATVIAN DIGITAL ZENITH CAMERA IN TEST APPLICATIONS

Janis Kaminskis<sup>1,2</sup>, Inese Janpaule<sup>1</sup>, Ansis Zarins<sup>1</sup>, Markus Rothacher<sup>2</sup>

(1) Institute of Geodesy and Geoinformatics, University of Latvia, Latvia

(2) Geodesy and Geodynamics Lab, Institute of Geodesy and Photogrammetry, ETH Zurich, Switzerland





# ETH

Eidgenössische Technische Hochschule Zürich Swiss Federal Institute of Technology Zurich





## Introduction

Development of a digital zenith telescope prototype, improved zenith camera construction and analysis of experimental vertical deflection measurements for applications in Latvian geodetic network has been performed at the Institute of Geodesy and Geoinformation (GGI), University of Latvia.

At first, the prototype camera has been constructed and tested. Original optical system, zenith camera construction design and control and data processing software was developed and hardware components were integrated.

A number of observation sessions were performed in Riga and outside Riga and a huge amount of observation data have been processed in order to evaluate prototype zenith camera properties, such as influence of fundament vibrations, convection, background lights, to find optimal structure of observation sessions.



Astrometric and gravimetric subsystems of the prototype camera:

• 20 cm catadioptric telescope, F=1373 mm

• CCD field of view 0.35 x 0.27 dg, 1360 x 1024 pixels (CCD resolution ~1" per pixel)

• Reference star catalogue: subset of NOMAD (Naval Observatory Merged Astrometric Dataset) up to 15<sup>m</sup>

• Reference stars per frame: 4 .. 23, average 12

• Star magnitude:  $6^m$  ..13<sup>m</sup> with 0.1-0.3 sec.

Design of improved zenith camera construction, based on acquired experience, has been completed. Expected accuracy of vertical deflection measurements is about 0.1".

The task now is to acquire a representative set of real observations as a proof of digital zenith camera's qualities and capacity and to promote it's commercial use.

Prototype camera design

#### expousure

• Source of apparent places: NOVAS (Naval **Observatory Vector Astrometry Software**)

• RMS of star image position: 0.3" .. 1.5", average 0.5"

• Zenith position accuracy for frame: 0.1" .. 0.2"

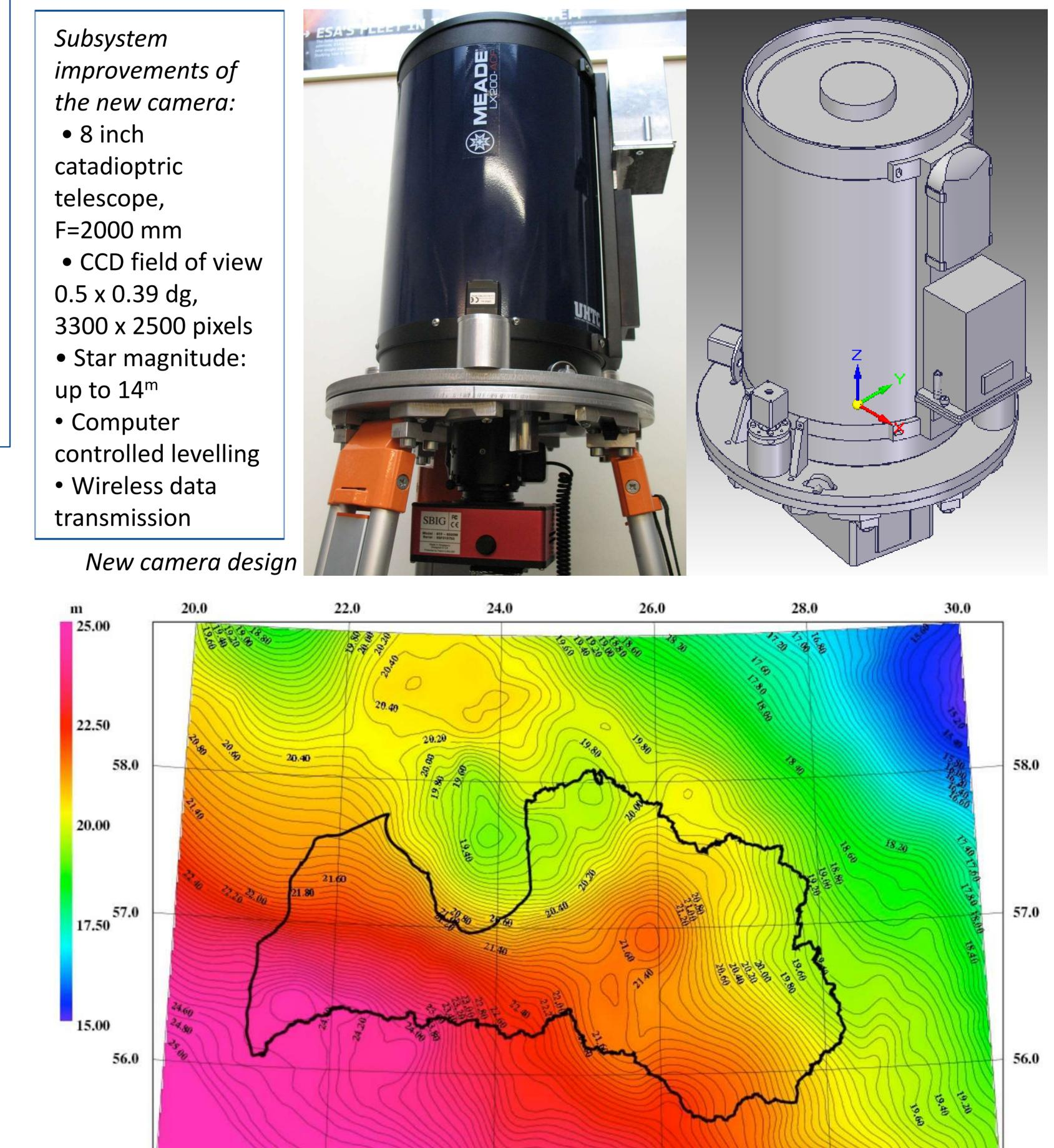
• Precision tiltmeter HRTM with 50 prad (~1e-5") resolution in +-2' range

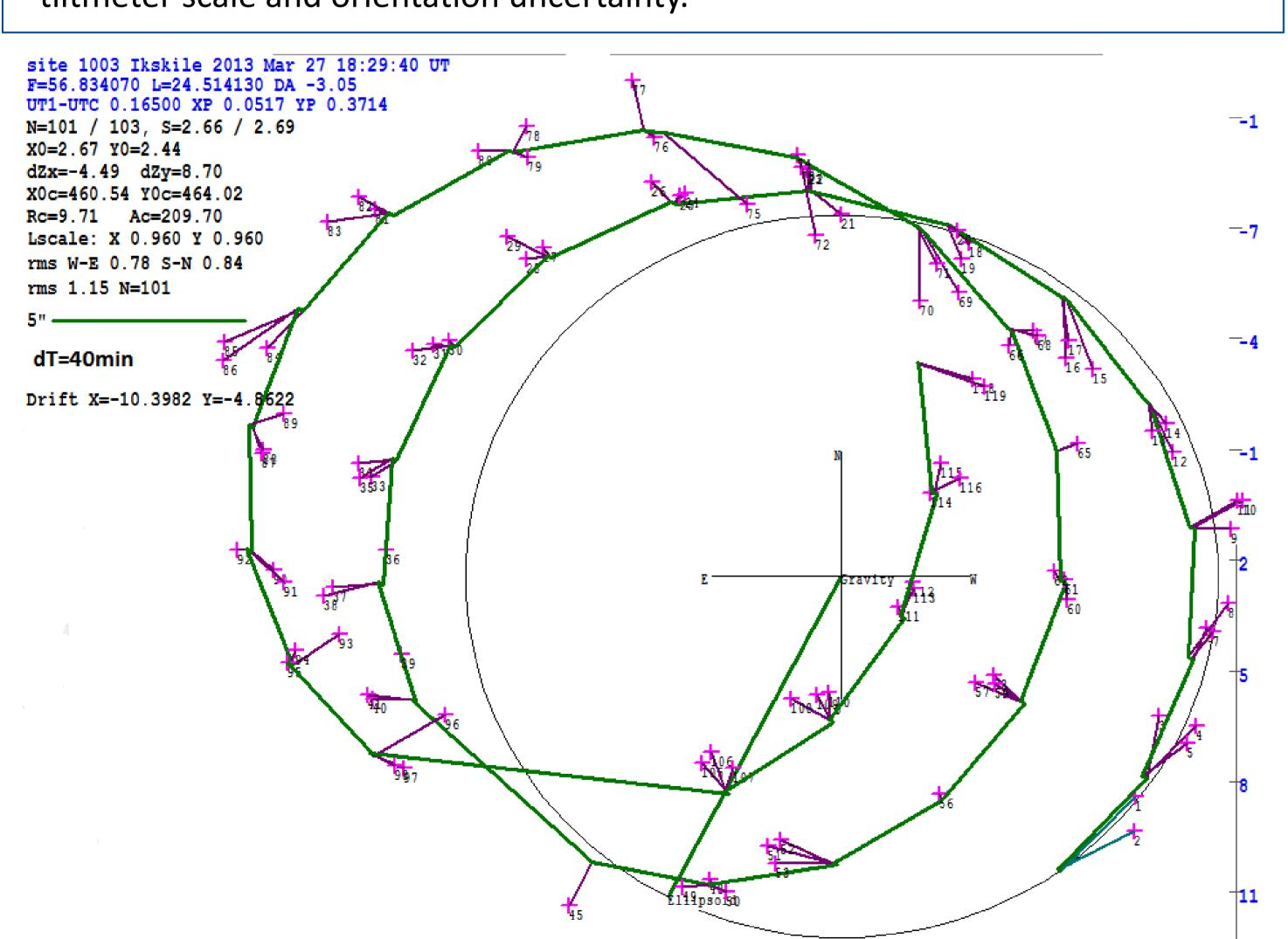
• Time scale resolution: 0.1 mks

## **Digital zenith camera**

Continuing digital zenith camera project, a prototype camera has been built and an extensive test research carried out, looking for solutions and design elements which might present problems and should be improved [1]. In general, camera properties were found close to expected. The most problematic aspect of prototype camera was mechanical stability of camera assembly. Effects of thermal deformations during observation sessions were found to be a serious disturbing factor. Also, necessity to improve extent of automation was obvious. As a result, an improved camera design was made. It uses different approach to observation process – motorized leveling will be performed in each camera position before measurements, ensuring, that tiltmeter readings are always small and minimizing problems rising from tiltmeter scale and orientation uncertainty.

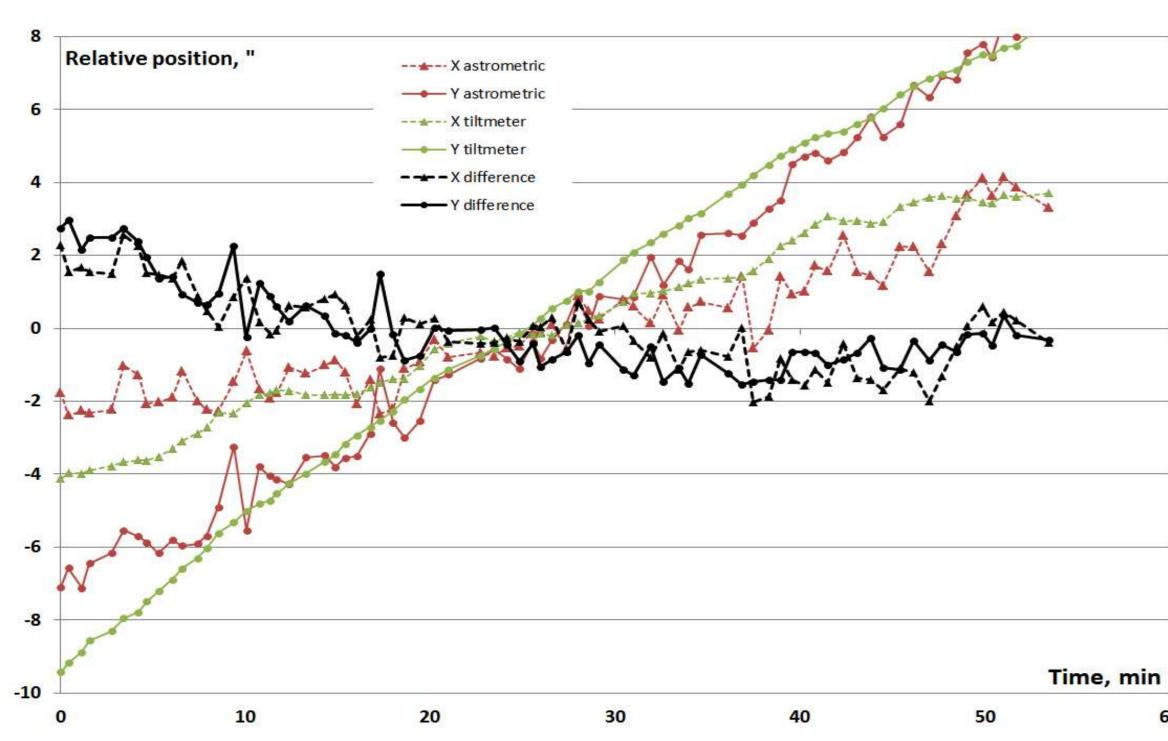
improvements of the new camera: • 8 inch catadioptric telescope, F=2000 mm 0.5 x 0.39 dg, • Star magnitude: up to 14<sup>m</sup>



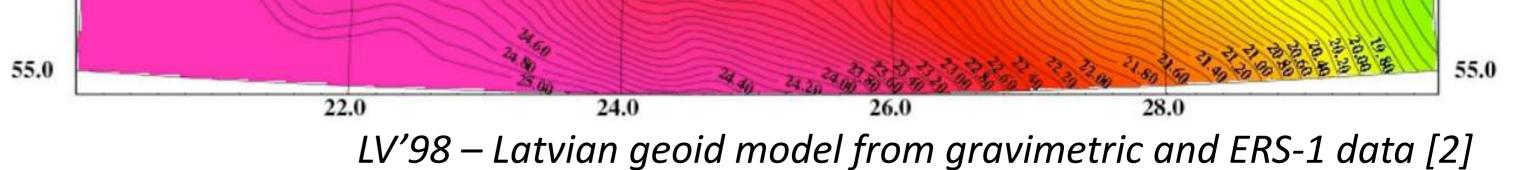


Difference between directions to reference ellipsoid normal and tiltmeter axis in rotating coordinate system. In ideal circumstances it should make circle with

radius of plumb line deflection value (shown by thin black line). In reality, thermal deformations changes tiltmeter axis direction relative to optical system, resulting in spiraling trajectory.



Drift plumb line and **O**T ellipsoidal zenith positions and difference of them in instrument coordinate system. Some bending of instrument assembly has occurred besides tilting of support surface, resulting in decidedly non-linear drift of tiltmeter and imager relative orientation. Observation sessions must be short (a few avoid most of minutes) to effects of this bending or include 60 them in linear drift model.



### References

1. Abele, M.; Balodis, J.; Janpaule, I.; Lasmane, I.; Rubans, A.; Zarins, A. 2012. Digital Zenith camera for vertical deflection determination, Geodesy and Cartography 38(4): 123–129. 2. Kaminskis J. Latvijas ģeoīda modelis un tā attīstība. Promocijas darbs. Rīga: RTU, 2010. - 150 lpp (ISBN 978-9934-507-27-4).

### Acknowledgement

This research is supported by Sciex-NMSch Project 13.325 REG -"Research on Earth Gravity by zenith cameras" and FOTONIKA-LV FP7-REGPOT-CT-2011-285912