Panel discussion "User needs for GNSS at high latitudes"

NKG General Assembly, Gothenburg Sweden September 1-4 2014

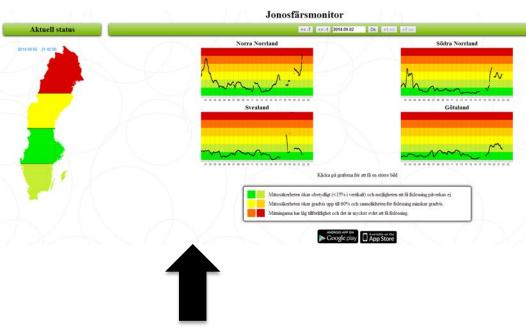
Peter.Wiklund@lm.se

Lars.jamtnas@lm.se www.swepos.se



Sweden stretches almost 1600 km from north to south, so we can expect quite large differences in ionospheric variability

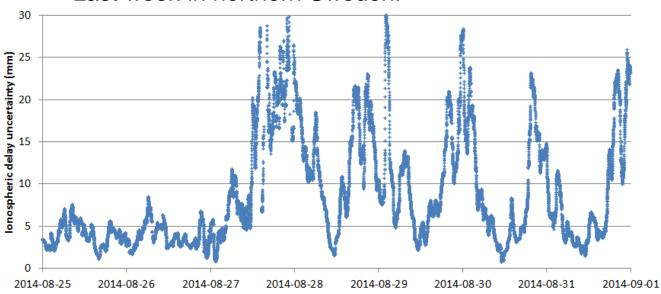




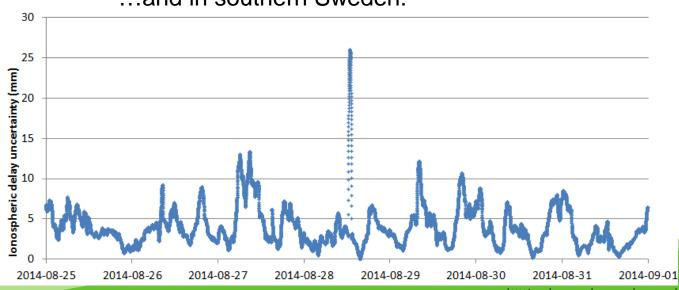
We track this variability with data from our GNSS stations track and pass it on to GNSS users as a real-time ionosphere monitoring service (@swepos.se)



Last week in northern Sweden:





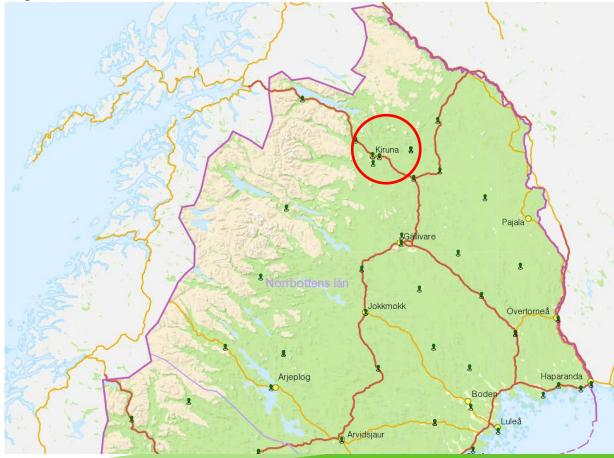


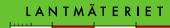
RTK monitoring stations track the performance of the realtime positioning service(s)





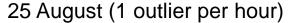
A number of GNSS stations have been added to the SWEPOS network in and around the city of Kiruna. The average distances between reference stations here are less than 10 km.

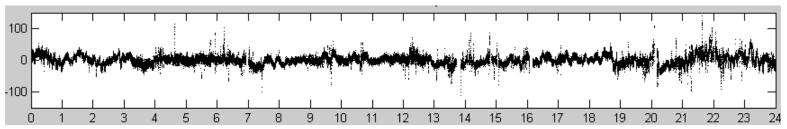




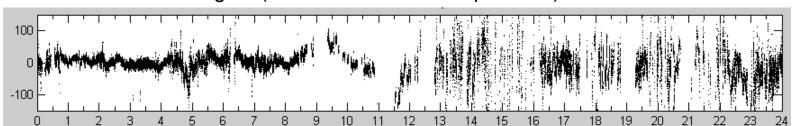
Example of time series from the Kiruna RTK monitoring station.

Height position residuals are in mm



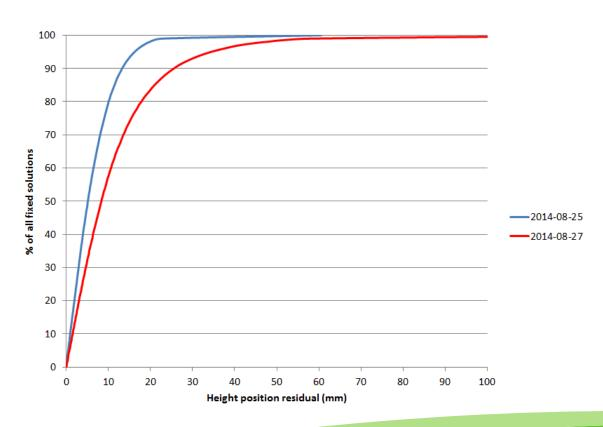


27 August (more than 50 outliers per hour)



The effect of the ionosphere on real-time positioning becomes apparent when we look at data from the Kiruna RTK monitoring station. Again, from last week:

- a 2 km baseline



The effect of the ionosphere on real-time positioning becomes apparent when we look at data from the Kiruna RTK monitoring station. Again, from last week:

- a 8 km baseline

