



## **National Report of Sweden**

NKG General Assembly 2010

Sundvollen, September 27th-30th 2010





Dan Norin, 2010-09-27, Sundvollen





## **Three organisations**



- Lantmäteriet
  - Gävle
- The Royal Institute of Technology (KTH)
  - Stockholm
- Onsala Space Observatory at Chalmers University of Technology
  - Göteborg















## Lantmäteriet



- The Swedish mapping, cadastral and land registration authority
- Geodetic department
  - Approximately 35 employees
  - Head: 2009-: 2007-200 -2007:
- 2009-:Mikael Lilje2007-2009:Clas-Göran Persson-2007:Anders Olsson









#### **SWEPOS**





- 195 stations
  - 37 Class A and 158 Class B

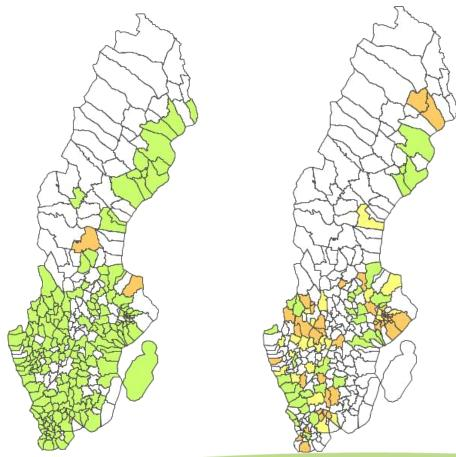








### SWEREF 99 and RH 2000











## **Absolute gravity**









## KTH



- Graduate programme
  - 3-25 students each year in Geomatics Engineering specialization of the MSc programme
  - Since autumn 2007, also a 2-year international master programme
- Postgraduate programme
  - 5 completed Ph.Ds since 2006
  - 6 active postgraduate students

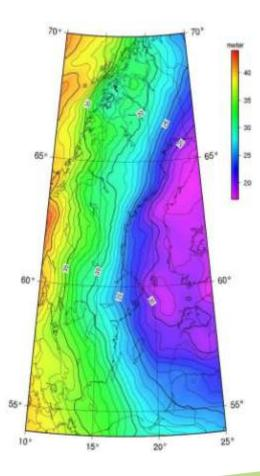








#### KTH





- Physical geodesy
  - Improving the theory and corrections needed in order to compute the geoid to 1 cm accuracy
  - LSMSA (Least Squares Modification of Stokes Formula with Additive Corrections)
    - Used for the Swedish geoid model SWEN08\_RH2000









### KTH











## **Onsala Space Observatory**



• Geodetic VLBI

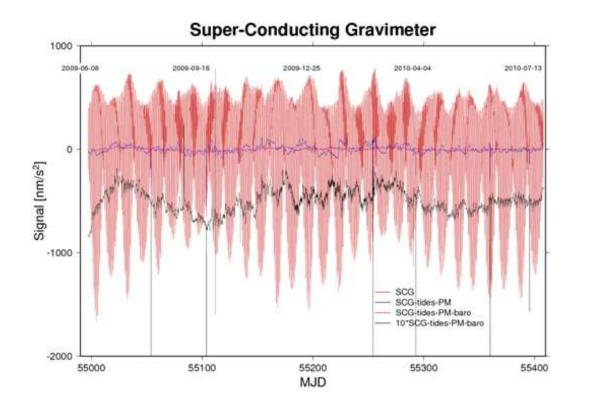








#### **Onsala Space Observatory**









#### **Onsala Space Observatory**










## **Questions?**





# Thank you for your attention!

#### National Report of Sweden <u>Dan Norin</u>, Lars E Sjöberg & Jan M Johansson

NKG General Assembly 2010

Sundvollen, September 27th-30th 2010



